

GENERAL NOTES

- 1) REFERENCE TO SURVEY FOR SASLEE MOSS, OVERLOOK, LLC. ETAL. BY MERIDIAN GEOMATICS, LLC, BRYAN C. LONG RLS 3107 DATED 6/28/2022, DRAWING #2022-164, PB 356 PG 158B
- 2) THIS PROPERTY IS IN AN AREA HAVING SPECIAL FLOOD HAZARDS PER FIRM PANEL 13139C0715G DATED 4/04/2018.
- 3) TOTAL PROPERTY AREA 4.80 ACRES
- 4) TAX PARCEL NUMBER 10085 000061 ZONED RESIDENTIAL
- 5) OWNER/SUBDIVIDER NAME, ADDRESS AND PHONE NUMBER: SAALEÉ MOSS OVERLOOK LLC. 8540 SPYGLASS DRIVE, DULUTH GA. 30097 CONTACT: NAVEEN KOMMINENI

MOBILE/TEXT 1(770)298-1014

MINIMUM REAR YARD 20'

- 6) SURVEYORS NAME, ADDRESS AND PHONE NUMBER: W C ELLIS PE RLS 2772 ANSCOT CT. SNELLVILLE 30278
- MOBILE/TEXT 1(404)556-6459 7) V-C VACATION-COTTAGE 3.8 ACRES MINIMUM LOT AREA 35,000 SF MINIMUM LOT FRONTAGE 50' MINIMUM FRONT YARD 55' FROM CL ROAD, OR 30' FROM PROPERTY MINIMUM SIDE YARD 10'

AR-III PORTION OF PROPERTY TO BE REZONED 1.0 ACRES

- 8) PROPOSED WATER SERVICE: LOTS 1 AND 2 PUBLIC WATER SERVICE LOTS 3, 4 AND 5 BY SEPTIC TANK
- 9) PROPOSED SEWER BY ONSITE WASTE MANAGEMENT SYSTEM. BY SEPTIC TANK DESIGN BASED ON A LEVEL 3 SOILS ANALYSIS PROVIDED BY MILL CREEK ENVIRONMENTSL LLC SYSTEM DESIGN BASED ON 3/4 BEDROOM RESIDENTIAL USE 3 FOOT WIDE STANDARD TRENCH AND SEPTIC TANK HAVING BOTH PRIMARY AND RESERVE DRAIN FIELDS

PROPOSED LOT LAYOUT FOR 2466 OLD FORK ROAD, GAINESVILLE GA., 30506

SAALEE MOSS OVERLOOK, LLC

LOCATED IN

2450

LAND LOT 85 10th LAND DISTRICT HALL COUNTY, GEORGIA SCALE 1"=50' DATE 3/23/2024

19324 \PROFESSIONAL/\(\mathcal{2}\),

1 OF 2

REV 8-5-24 change ohp label to barb wire fence label REV 7-16-24 removed soils setbacks well setbacks added lot sf REV 6-28-24 add easement note to lot 5 REV 5-5-24 6 LOTS TO 5 ADD WELLS

REV 6-16-24 add garage notes, add drive removal note

TOTAL SITE AREA 209,173 SQ. FT. 4.802 ACRES

THIS BLOCK RESERVED FOR COURT CLERK

ZONING: AR-III

SETBACKS FRONT = 40' FT SIDE = 15' FTREAR = 25' FT

MIN. LOT SIZE = 43,560 SQ.FT.

MIN. FRONTAGE = 50' FT. **BOUNDARY REFERENCES:**

SUBJECT DEED BOOK 6099, PAGE 308 2. PLAT BOOK 181, PAGE 151B

3. SEE ADJOINERS

ADDRESS(S)

2446 OLD FORK ROAD GAINESVILLE, GEORIGA, 30506 FLOOD NOTE

AS PER THE F.I.R.M. FLOOD INSURANCE RATE MAP HALL COUNTY COMMUNITY PANEL NO. 13139 C 0715 G DATED APRIL 04, 2018. THIS PROPERTY IS IN AN AREA HAVING SPECIAL FLOOD

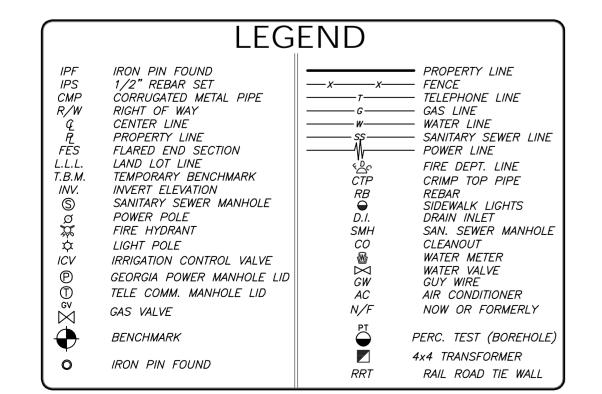
LEGAL DESCRIPTION

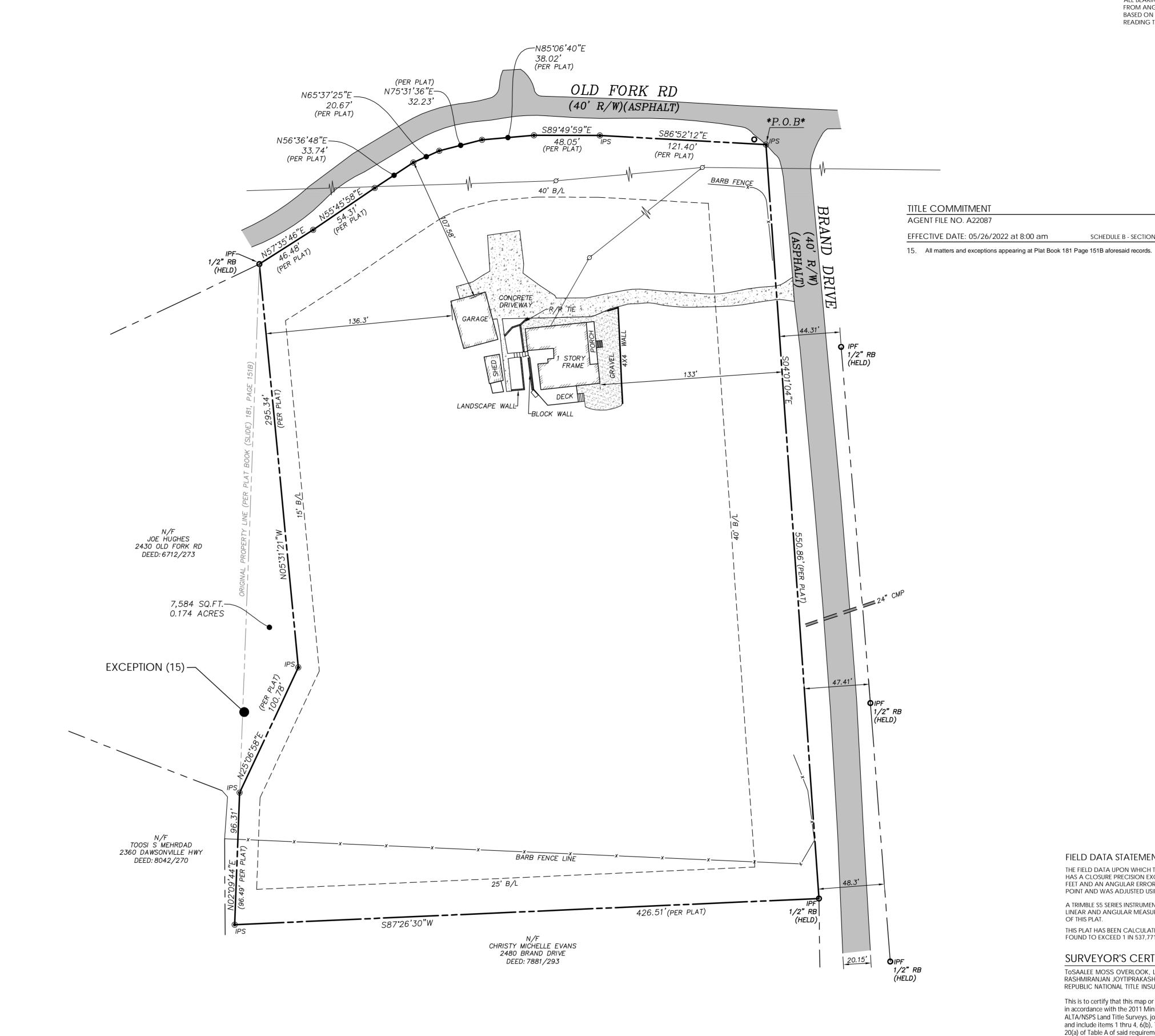
All that tract or parcel of land lying and being in Land Lot 85 of the 10th District, Hall County, Georgia, and more particularly described; this property is also more particularly described as follows:

Beginning at the mitered intersection of the southerly right of way of Old Fork Road and westerly right of way of Brand Drive, said point being the TRUE POINT OF

From the TRUE POINT OF BEGINNING, as thus established, proceed, along right of way of Brand Drive, South 14°01'04" East a distance of 550.86 feet to a iron pin found (1/2" rebar); thence, leaving said right of way of Brand Drive, South 87°26'30" West a distance of 426.51 feet to a point; thence, North 02°09'44" East a distance of 96.31 feet to a point; thence, North 25°06'58" East a distance of 100.78 feet to a point; thence, North 05°31'21" West a distance of 295.34 feet to an iron pin found (1/2" rebar) on the southerly right of way of Old Fork Road, thence, along said tight of way of Old Fork Road, North 57°35'46" East a distance of 46.48 feet to a point; thence, North 55°45'58" East a distance of 54.31 feet to a point; thence, North 56°36'48" East a distance of 33.74 feet to point; thence, North 65°37'25" East a distance of 20.67 feet to a point; thence, North 75°31'36" East a distance of 32.23 feet; thence, North 85°06'40" East a distance of 38.02 feet to a point; thence, South 89°49'59" East a distance of 48.05 feet to a point; thence, South 86°52'12" East a distance of 121.40 feet to a point and the TRUE POINT OF BEGINNING;

Said tract or parcel contains 209,173 square feet or 4.802 acres.





FIELD DATA STATEMENT

THE FIELD DATA UPON WHICH THIS MAP OR PLAT IS BASED HAS A CLOSURE PRECISION EXCEEDING ONE FOOT IN 10,000+ FEET AND AN ANGULAR ERROR OF 5 SECONDS PER ANGLE POINT AND WAS ADJUSTED USING COMPASS RULE.

A TRIMBLE S5 SERIES INSTRUMENT WAS USED TO OBTAIN THE LINEAR AND ANGULAR MEASUREMENTS FOR THE PREPARATION

THIS PLAT HAS BEEN CALCULATED FOR CLOSURE AND IS FOUND TO EXCEED 1 IN 537,771

SURVEYOR'S CERTIFICATE

Tosaalee moss overlook, LLC., Joytiprakash international, Inc., RASHMIRANJAN JOYTIPRAKASH, SMITA JOYTIPRAKASH, JUNG H. KIM, OLD REPUBLIC NATIONAL TITLE INSURANCE COMPANY

ALL BEARINGS ARE CALCULATED FROM ANGLES TURNED, AND ARE BASED ON SINGLE MAGNETIC

READING TAKING IN FIELD.

SCHEDULE B - SECTION II

(AS SHOWN)

This is to certify that this map or plat and the survey on which it is based were made in accordance with the 2011 Minimum Standard Detail Requirements for ALTA/NSPS Land Title Surveys, jointly established and adopted by ALTA and NSPS, and include items 1 thru 4, 6(b), 7(a) and (b)(1), 8 thru 10, 11(a), 13, 16, 18 thru

20(a) of Table A of said requirements. The field work was completed on JUNE 27, 2022.

This 28th day of JUNE, 2022.

SURVEYOR'S CERTIFICATION This plat is a retracement of an existing parcel or parcels of land and does not subdivide or create a new parcel or make any changes to any real property boundaries. The recording information of the documents, maps, plats, or other instruments which created the parcel or parcels are stated hereon. RECORDATION OF THIS PLAT DOES NOT IMPLY APPROVAL OF ANY LOCAL JURISDICTION, AVAILABILITY OF PERMITS, COMPLIANCE WITH LOCAL REGULATIONS OR REQUIREMENTS, OR SUITABILITY FOR ANY USE OR PURPOSE OF THE LAND. FUTHERMORE, THE UNDERSIGNED LAND SURVEYOR CERTIFIES THAT THIS PLAT COMPLIES WITH THE MINIMUM TECHNICAL STANDARDS FOR PROPERTY SURVEYS IN GEORGIA AS SET FORTH IN THE RULES AND REGULATIONS OF THE GEORGIA BOARD OF REGISTRATION FOR PROFESSIONAL ENGINEERS AND LAND SURVEYORS AND AS SET FORTH IN THE O.C.G.A. SECTION 15-6-67.



ALTA/NSPS LAND TITLE SURVEY for

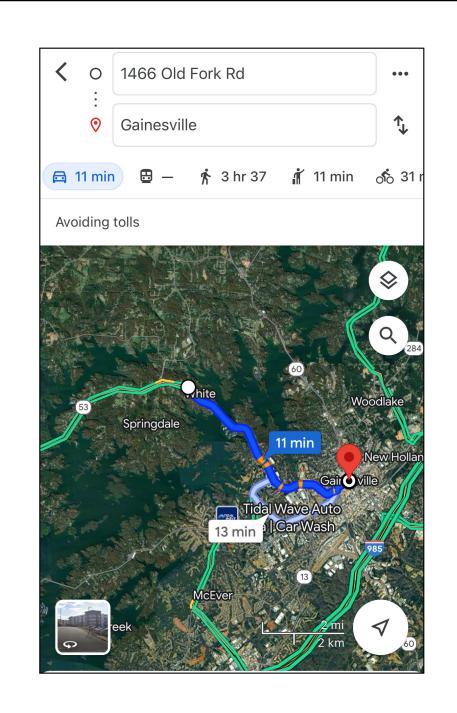
REVISIONS:

PLAT BOOK (SLIDE) 356, PAGE 158B LAND LOT 85 of the 10th DISTRICT HALL COUNTY, GEORGIA DATE: 06/28/2022 SCALE: 1"= 40'



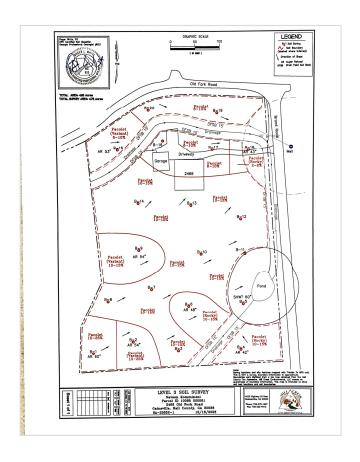
2551 ROSWELL ROAD Marietta, Georgia 30067 phone: (770) 675-6197 surveyingatlanta@gmail.com

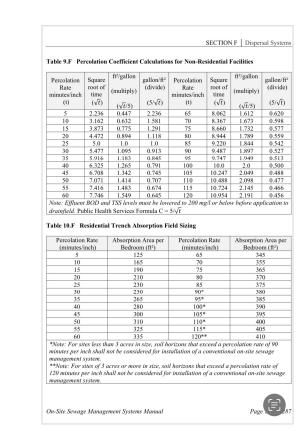
DRWN BY D.C.D. JOB NO. 2022-164



COUNTY: Hall DATE: December 18, 2023 CONTACT: Mr. Naveen Kommineni						
SITE LOC	ATION ADI	RESS: 2466	Old Fork Ro	ad, Gainesville,	Georgia 30506	
PHONE NUMBER: 770-928-1014 SCALE: 1"= 50"						
SCALE: 1	- 30					
			SOIL PRO	PERTIES		
SOIL SERIES ^{as} (SEE SUITABILITY CODES)	SLOPE TO (RANGES OF SOIL TYPE)	REFUSAL LAYER ⁽³⁾ (INCHES BGS)	DEPTH TO (5) SEASONAL HIGH H ₂ O TABLE (INCHES BGS)	ABSORPTION RATE ^{DNO} AT RECOMMENDED TRENCH DEPTH (MININCH)	RECOMMENDED ⁽³⁾⁽⁵⁾ TRENCH DEPTH (INCHES BGS)	SUITABILITY® COE
	(Verified)	(Verified)	(Verified)	(Predicted)	(Verified)	
Pacolet Soil Series	15-25%	60	>60	55	28-36	A
Pacolet (Variant) Soil Series	15-25%	54	>54	55	28-30	A
Pacolet (Rocky) Soil Series	10-15%	42-48	>42	65	24-30 (with an ATU and LP chambers)	R
Pacolet Soil Series	10-15%	>65	>65	55	28-40	A
Pacolet (Variant) Soil Series	10-15%	54	>54	55	28-30	A
Pacolet Soil Series	6-10%	60	>60	55	24-29	A
Pacolet (Variant) Soil Series	6-10%	53	>53	55	24-29	A
Pacolet (Rocky) Soil Series	2-6%	43	>43	65	16-19 (with LP®)	R
1 E 2 E 3 E 4 E 5 L	ased on Georgia	RCS descriptions. DPH Manual for C sifier interpretation		stems, Table 2.C. s and soil classification	on.	







DLD FORK ROAD 40' R/W

32.23' \$ 89°49'59"E

N 75°31'36"E

N 85°06'40"E

38.02'

38.02' existing asphalt S 86°52′12″E 121.40′ overhead powerline JEXISTING WATER SERVICE TO BY PUBLIC 3/4"METER A BR \supset PROPOSED WATER SERVICE
BY PUBLIC 3/4"METER PROPOSED WATER SERVICE
BY PUBLIC 3/4 METER WELL N 87°26′30"E I DT AREA ⊕B-N 87°26′30″E S 87°26′30″W 426.51′

GENERAL NOTES

- 1) REFERENCE TO SURVEY FOR SASLEE MOSS, OVERLOOK, LLC. ETAL. BY MERIDIAN GEOMATICS, LLC, BRYAN C. LONG RLS 3107 DATED 6/28/2022, DRAWING #2022-164, PB 356 PG 158B
- 2) THIS PROPERTY IS IN AN AREA HAVING SPECIAL FLOOD HAZARDS PER FIRM PANEL 13139C0715G DATED 4/04/2018.
- 3) TOTAL PROPERTY AREA 209,173 SF 4.802 ACRES
- 4) TAX PARCEL NUMBER 10085 000061 ZONED RESIDENTIAL
- 5) OWNER/SUBDIVIDER NAME, ADDRESS AND PHONE NUMBER: SAALEE MOSS OVERLOOK LLC.
 8540 SPYGLASS DRIVE, DULUTH GA. 30097
 CONTACT:
 NAVEEN KOMMINENI

MOBILE/TEXT 1(770)855-2254

- 6) SURVEYORS NAME, ADDRESS AND PHONE NUMBER: W C ELLIS PE RLS 2772 ANSCOT CT. SNELLVILLE 30278 MOBILE/TEXT 1(404)556-6459
- 7) V-C VACATION-COTTAGE

 MINIMUM LOT AREA 43,560 SF NON-PUBLIC(INDIVIDUAL WELL)MOSMS TABLE 16.M

 MINIMUM LOT AREA 35,000 SF W/CO. WATER

 MINIMUM LOT FRONTAGE 50'

 MINIMUM FRONT YARD 55' FROM CL ROAD, OR 30' FROM PROPERTY

 MINIMUM SIDE YARD 10'

 MINIMUM REAR YARD 20'
- 8) PROPOSED WATER SERVICE: LOTS 1 AND 2 PUBLIC WATER SERVICE LOTS 3, 4 AND 5 BY SEPTIC TANK
- 9) PROPOSED SEWER BY ONSITE WASTE MANAGEMENT SYSTEM.
 BY SEPTIC TANK DESIGN BASED ON A LEVEL 3 SOILS
 ANALYSIS PROVIDED BY MILL CREEK ENVIRONMENTSL LLC
 SYSTEM DESIGN BASED ON 3/4 BEDROOM RESIDENTIAL USE
 3 FOOT WIDE STANDARD TRENCH AND SEPTIC TANK HAVING
 BOTH PRIMARY AND RESERVE DRAIN FIELDS
- 10) PACOLET SOILS 45 MIN/INCH ABSORPTION RATE

PER APPENDIX F 325 SF PER BEDROOM /3' TRENCH 108.33 EA X 3 = 325 LF PROPOSED 1000 GAL SEPTIC TANK PROPOSED 325' PRIMARY PROPOSED 325' SECONDARY (RESERVE) ALTERNATE SYSTEM (HIGH CAPACITY CHAMBER SYSTEM) 108 33 LF PER BEDROOM X 0.666 = 73 LF PER BEDROOM X 3 = 219 LF CHAMBER

PROPOSED SEPTIC TANK LAYOUT PLAN FOR

2466 OLD FORK ROAD, GAINESVILLE GA., 30506

LOCATED IN

SAALEE MOSS OVERLOOK, LLC

ORG SURVE 50

LAND LOT 85

10th LAND DISTRICT

HALL COUNTY, GEORGIA

SCALE 1"=50'

DATE 3/23/2024



REV 6-28-24 add hatching to drives and houses add easement note to lot 5 2 REV 6-16-24 re—issue with primary field lines prominent REV 5-5-24 6 LOTS TO 5 ADD WELLS

375

