		Image: Contract of the contra
Photo sim location	Distance to proposed tower	I OWEL ECCATOR
Location #1	1,270'	3
	3,730'	
Location #2	4,750'	
Location #3		
	6,260'	
Location #3		
Location #3 Location #4 Location #5 Location #6	6,260' 4,740' 3,720'	
Location #3 Location #4 Location #5	6,260' 4,740'	


Location Map

Kimley **»Horn**

Verizon Wireless - Pond Fork 4416 Holly Springs Road Gillsville, GA 30543 Hall County








Proposed

Location #1 - View looking south southwest from Holly Springs Road

Kimley **»Horn**






Location #2 - View looking west northwest from Holly Springs Road






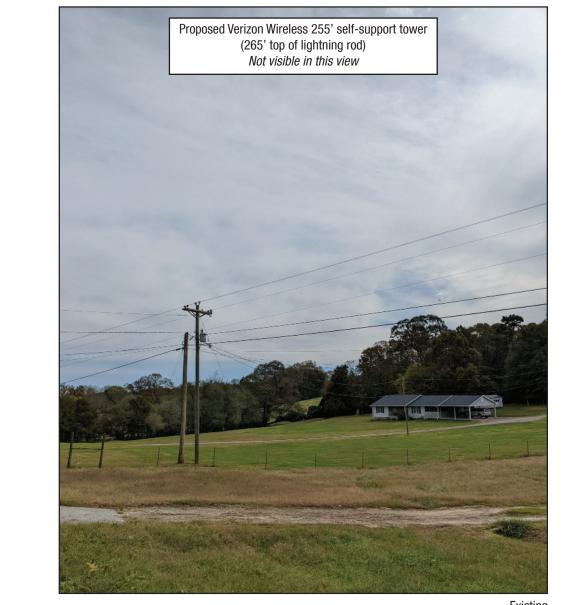


Location #3 - View looking northwest from Buffington Drive

Kimley **»Horn**








Location #5 - View looking east northeast from 3 Bridges Road

Kimley **»Horn**





Location #6 - View looking southeast from 3 Bridges Road

Kimley **»Horn**






Kimley **»Horn**

Wagener, SC 29164 Aiken County





Location #8 - View looking south from Holly Springs Road

Kimley **»Horn**

